

TOWN OF MALABAR TOWN COUNCIL MEETING MONDAY March 2, 2020 7:30 PM 2725 MALABAR ROAD MALABAR, FLORIDA



TRAILS AND GREENWAYS COMMITTEE REPORT

T&GC Unofficial Mission

Plan, enhance, and maintain the trails and greenways of the Town of Malabar to assure the sustainability of our environmentally protected lands so that current and future generations are encouraged to get outside to safely enjoy nature.

Coordinate these efforts by networking with neighboring communities so that the resulting trail system flows from one to another - serving all.

TRAILS AND GREENWAYS COMMITTEE REPORT

MEMBERSHIP - STRUCTURE - MEETINGS - WORK EVENTS

MEMBERSHIP - Opportunity!

Drew Thompson – Chair & TOM Rep / TPO BPTAC

Murray Hann – Vice Chair Trail Partners Rep /TPO BPTAC

Dorothy Carmel – TOM Recording Secretary

Barbara Cameron – Committee Member

Annelie Harvey - Committee Member

Bob Wilbur – Committee Member

Vacancy 1 – Committee Member



STRUCTURE

www.MalabarTrails.org

T&GC submits fiscal impacting ideas via Parks & Recreation Board

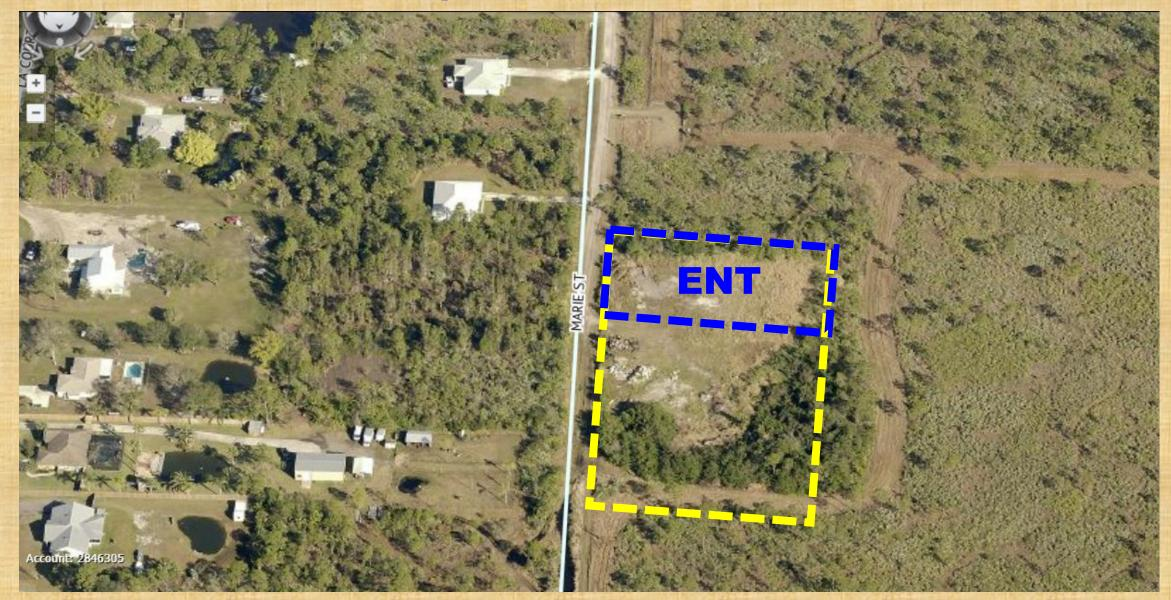
MEETINGS

Monthly – 2nd Monday 6:00 PM, TOM Town Hall

WORK EVENTS

Scheduled at monthly meeting (Sat ???? - Noon @ ?????? TH)

Eagle's Nest Trailhead - Future site Prior TOM Compound on Marie Street - Parcel 1



Marie Street – Trail Signage Update T&GC Work Event of Feb 29, 2020 Objective

Place signage at key points along Marie Street to improve trail user and driver understanding of trail routes and trail heads.

*This signage will be referenced to possible volunteers in future announcements of work events to develop the ENT.



Sand Hill Trailhead - Marie Street Entrance



Sand Hill Trailhead - Marie Street Entrance



Sand Hill Trailhead - Marie Street Entrance



Sand Hill Trailhead - Malabar Scrub Sanctuary East (Back) Entrance



Sand Hill Trailhead - Malabar Scrub Sanctuary East (Back) Entrance



Sand Hill Trailhead - Malabar Scrub Sanctuary East (Back) Entrance



Marie Street & Malabar Rd - NW Corner



Marie Street & Malabar Rd - NW Corner



Marie Street & Malabar Rd - SW Corner



Marie Street & Glatter Rd - NW Corner




Marie Street & Glatter Rd - NW Corner



Marie Street & Glatter Rd - NW Corner




Marie Street & Glatter Rd - SE Corner



Marie Street & Glatter Rd – SE Corner




Oakmont Preserve - Marie Street Entrance - NE Corner




Oakmont Preserve - Marie Street Entrance - NE Corner



Oakmont Preserve - Marie Street Entrance - SE Corner



Oakmont Preserve - Marie Street Entrance - SE Corner



Oakmont Preserve - Marie Street Entrance - SE Corner




Oakmont Preserve - Marie Street - South End of Fence



Oakmont Preserve - Marie Street - South End of Fence



Eagle's Nest Trailhead - Marie Street Alert



Eagle's Nest Trailhead - Marie Street Alert



Eagle's Nest Trailhead - Marie Street Alert



Eagle's Nest Trailhead – Future Entrance Sign

WELCOME TO EAGLE'S NEST TRAILHEAD TOWN OF MALABAR

THIS AL TUTTLE TRAIL IS PART OF THE PROPOSED 22-MILE SOUTH BREVARD COUNTY LINEAR TRAIL SYSTEM







Swallow-Tailed Kite Trailhead – Future Entrance Sign (Trailhead at north end of Corey Rd)

WELCOME TO
SWALLOW-TAILED KITE TRAILHEAD
TOWN OF MALABAR

THIS AL TUTTLE TRAIL IS PART OF THE PROPOSED 22-MILE SOUTH BREVARD COUNTY LINEAR TRAIL SYSTEM





